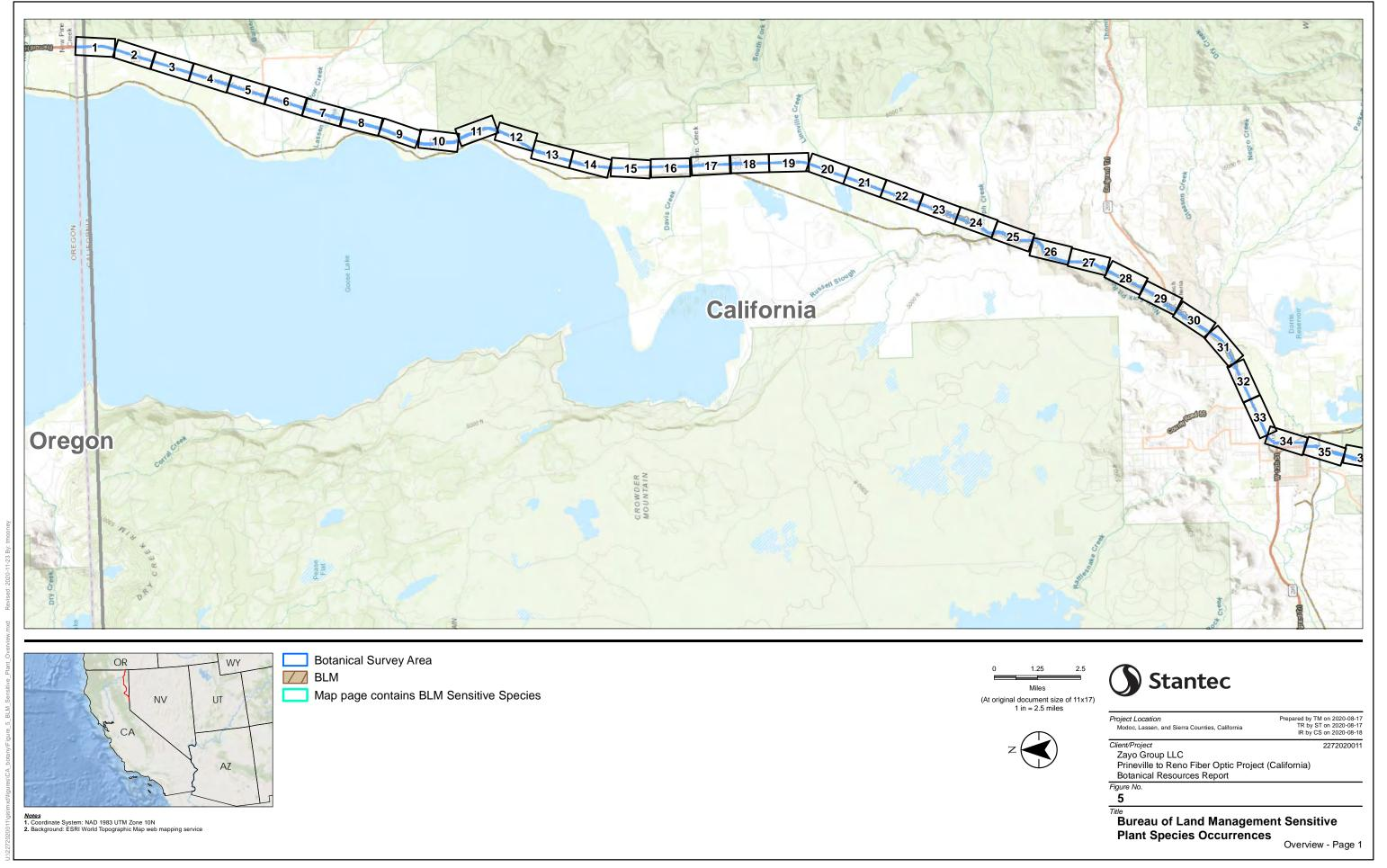
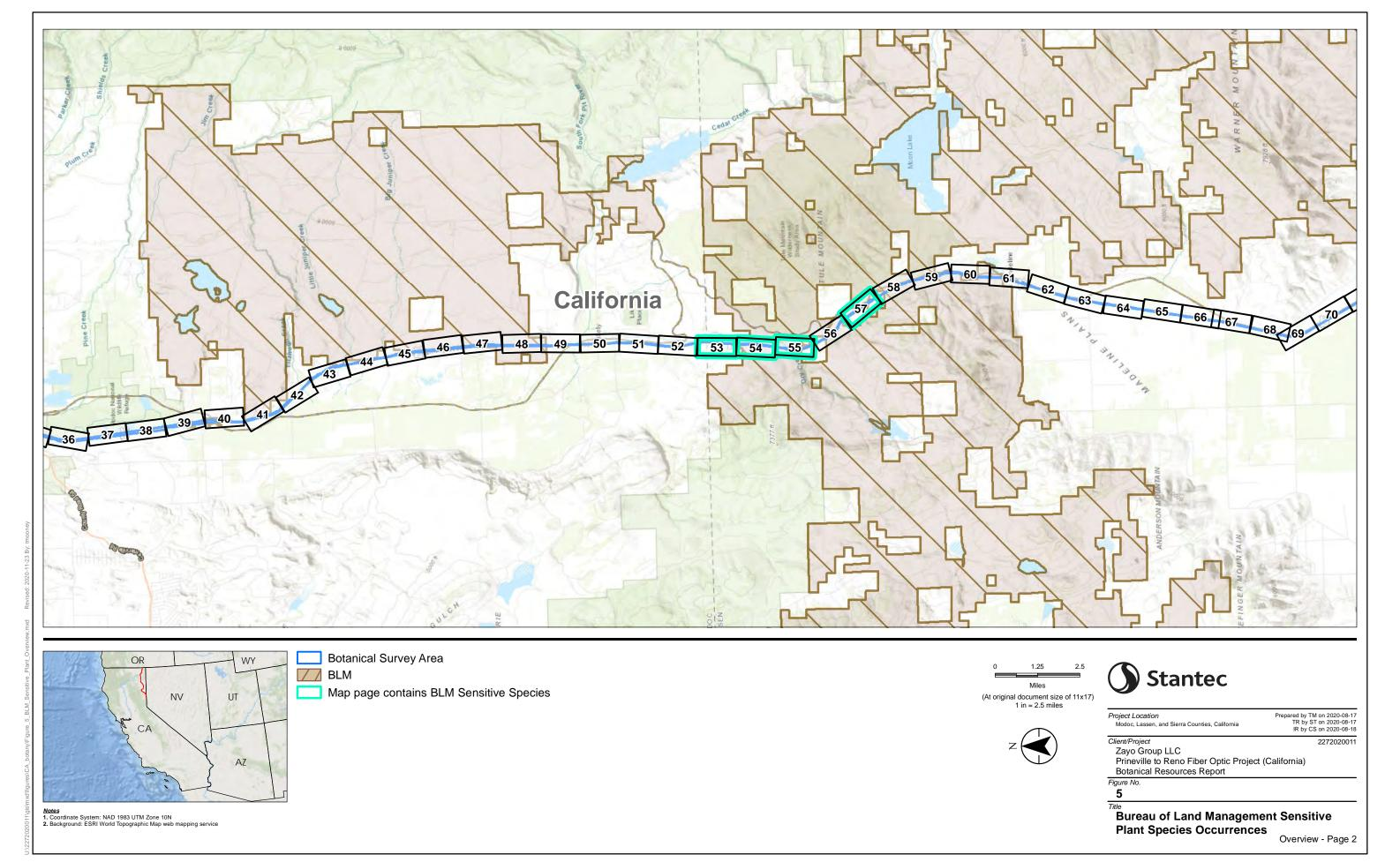
#### PRINEVILLE-TO-RENO FIBER OPTIC PROJECT

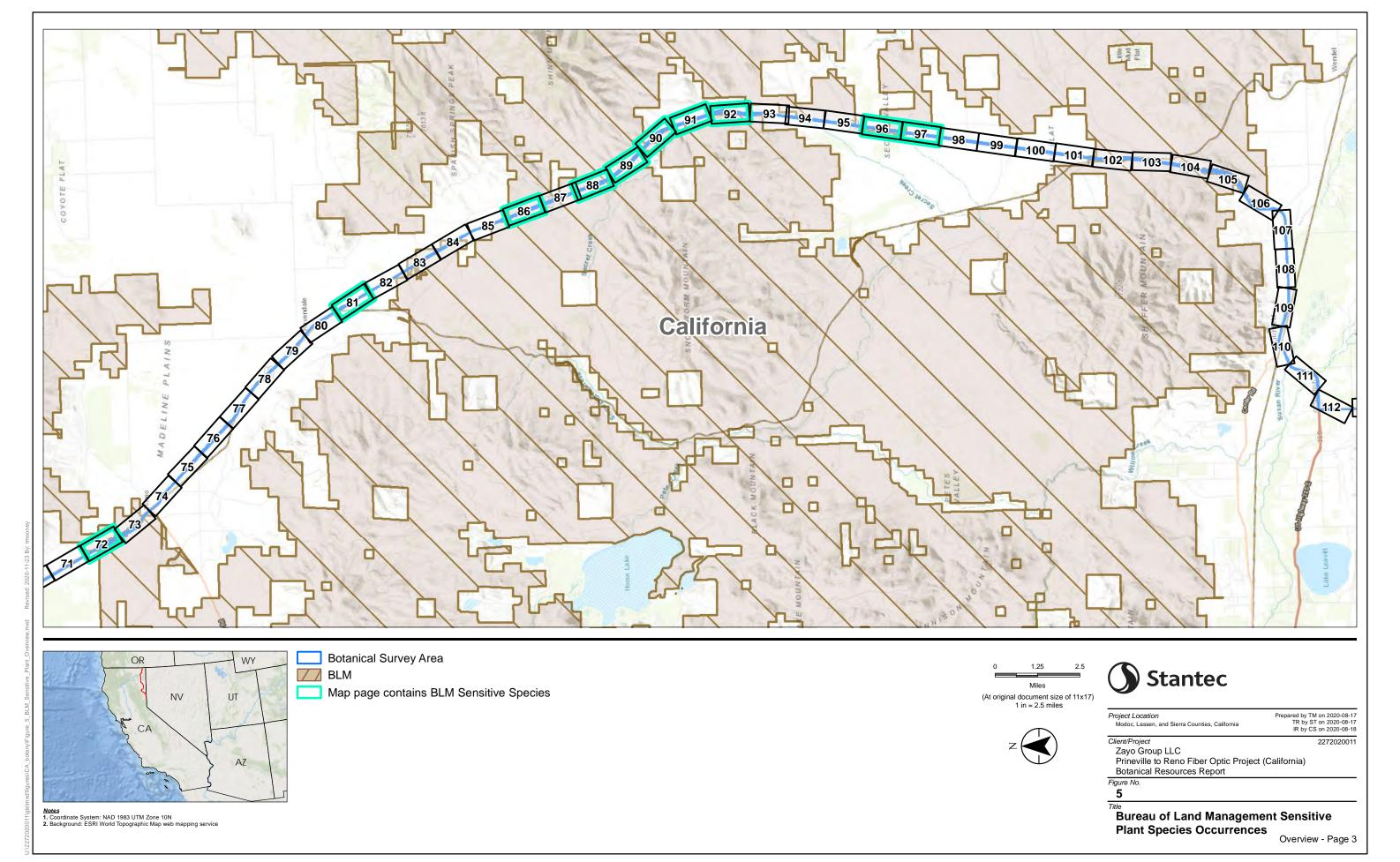
Botanical Resources Report September 16, 2020

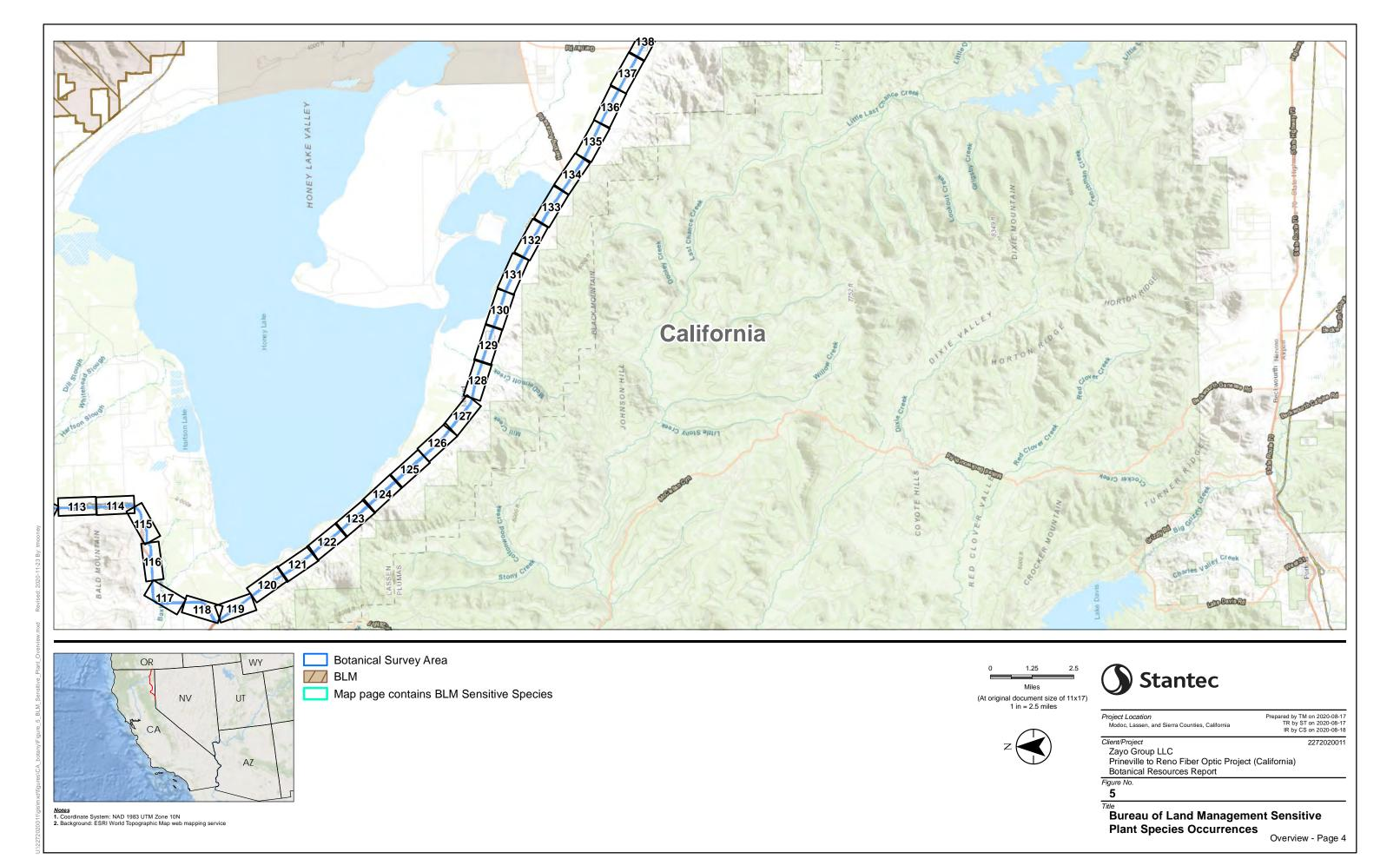
# **FIGURES**

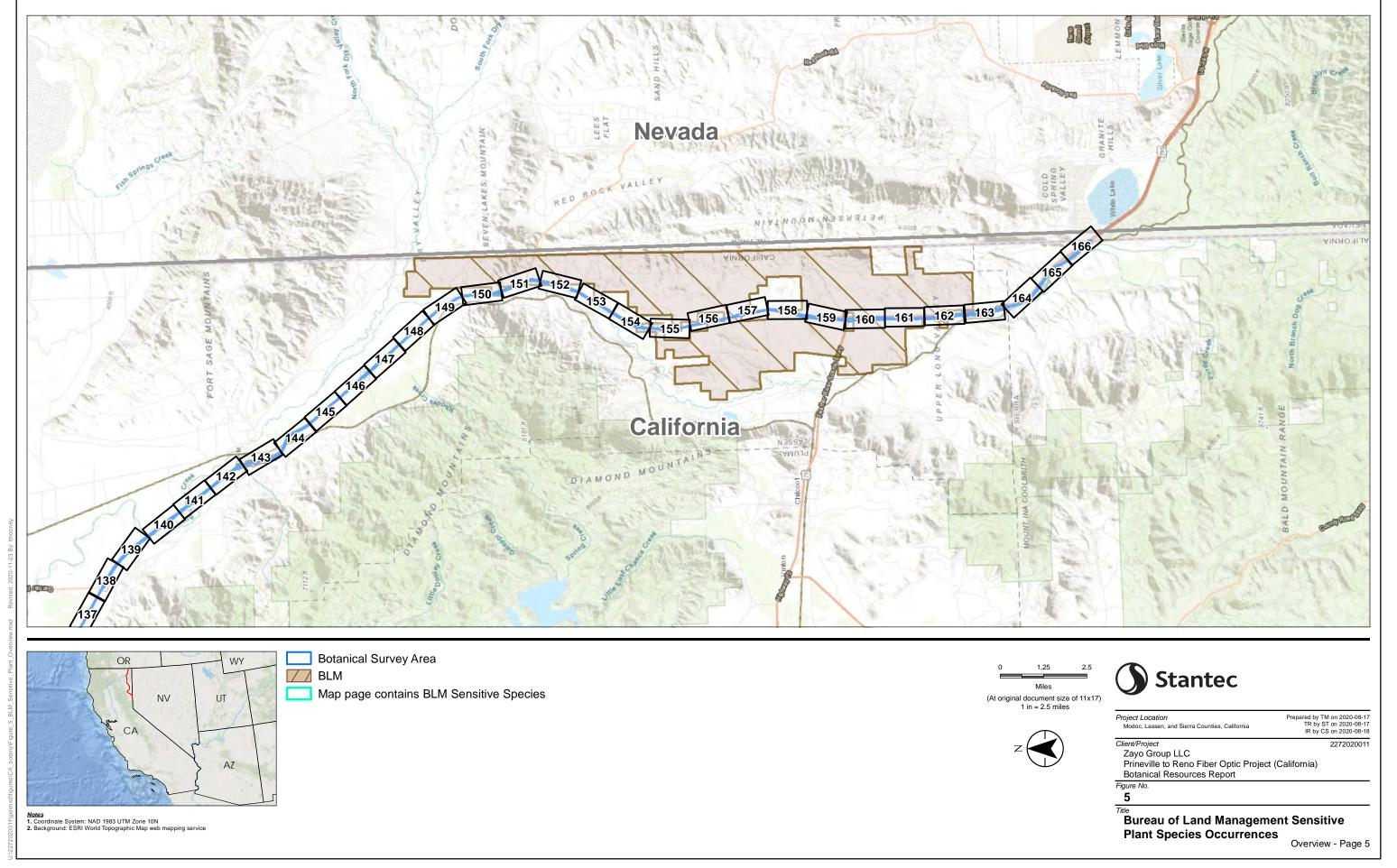
CONTAINS CONFIDENTIAL INFORMATION - NOT FOR GENERAL DISTRIBUTION

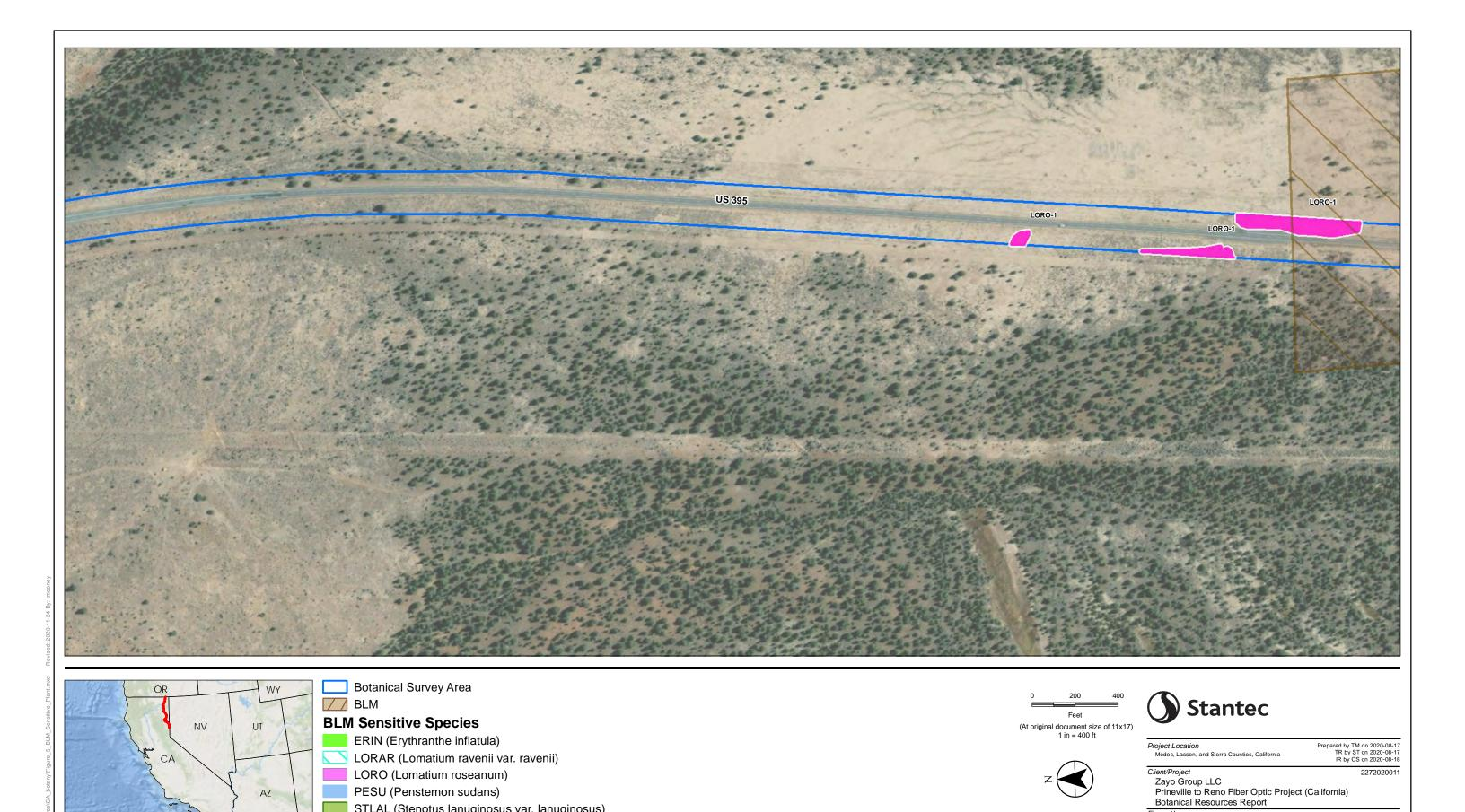












Disclaimer: This document has been prepared based on information provided by others as cited in the Notes section. Stantec has not verified the accuracy and/or completeness of this information are result. Stantec assumes no responsibility for data supplied in electronic format, and the recipient accepts full responsibility for verifying the accuracy and/or completeness of this information are result. Stantec assumes no responsibility for data supplied in electronic format, and the recipient accepts full responsibility for verifying the accuracy and/or completeness of the data.

Figure No. 5

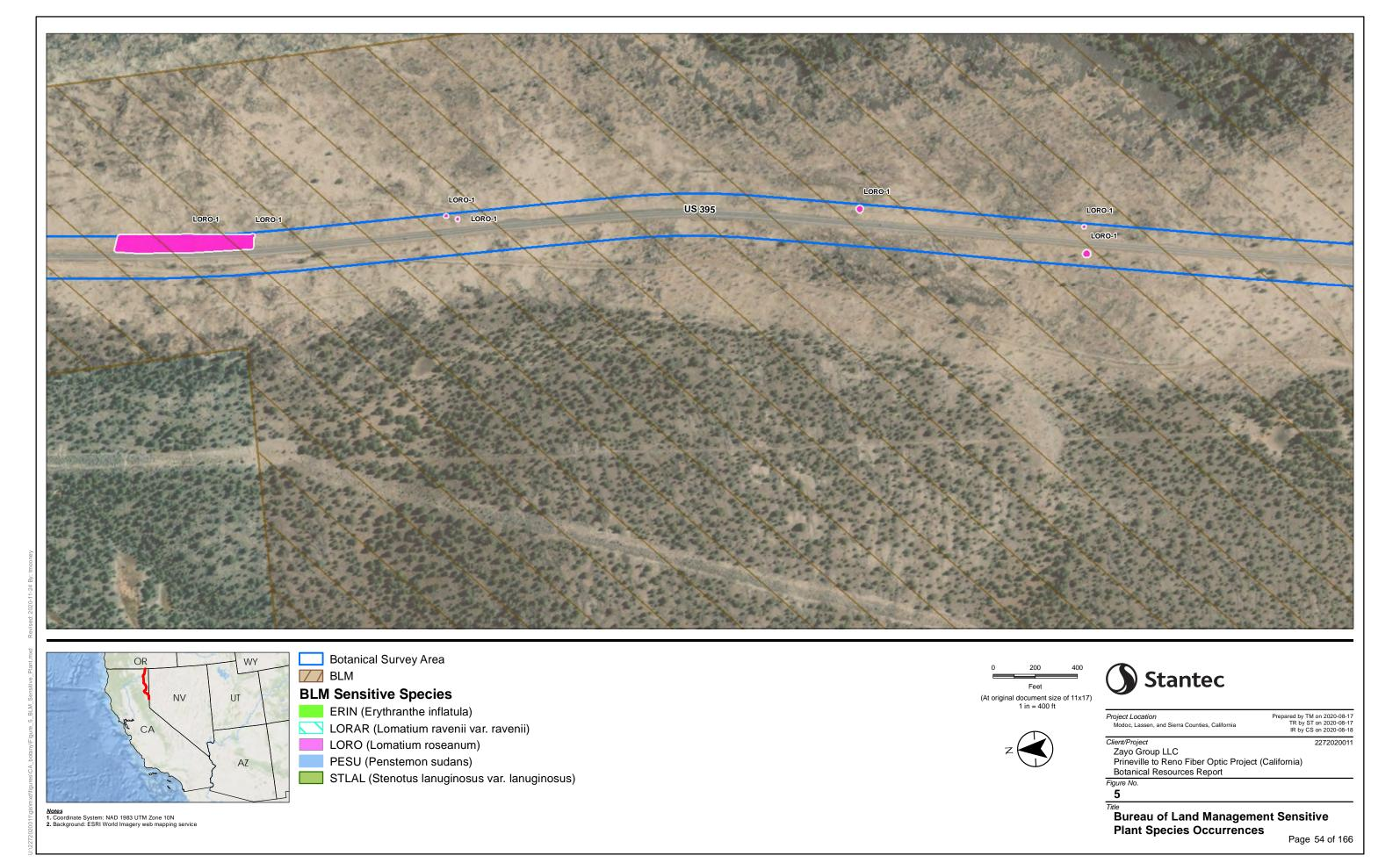
Bureau of Land Management Sensitive

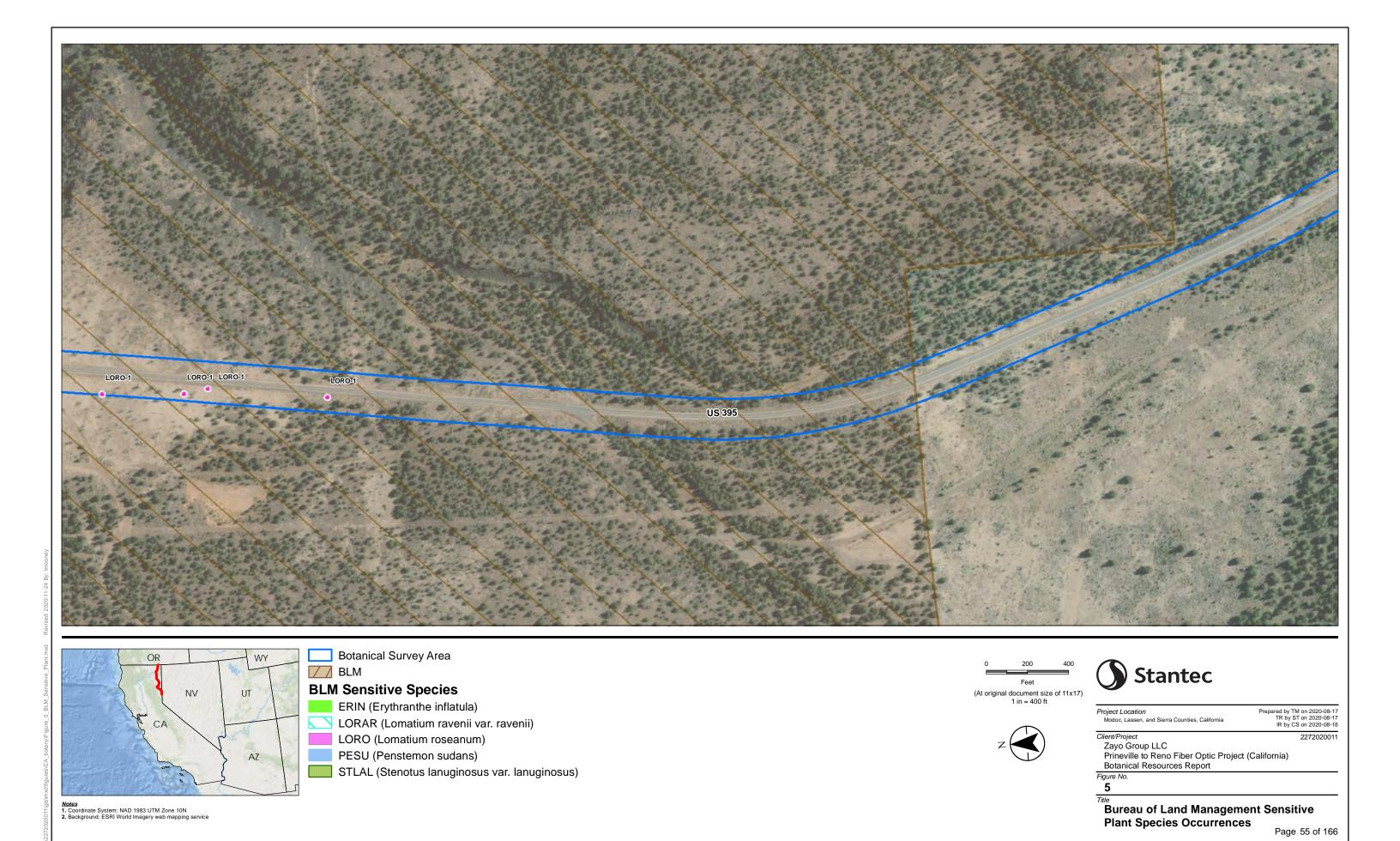
Page 53 of 166

Plant Species Occurrences

STLAL (Stenotus lanuginosus var. lanuginosus)

Notes
1. Coordinate System: NAD 1983 UTM Zone 10N
2. Background: ESRI World Imagery web mapping service









Botanical Survey Area

// BLM

### **BLM Sensitive Species**


ERIN (Erythranthe inflatula)

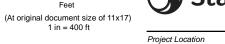
LORAR (Lomatium ravenii var. ravenii)

LORO (Lomatium roseanum)

PESU (Penstemon sudans)

STLAL (Stenotus lanuginosus var. lanuginosus)









Modoc, Lassen, and Sierra Counties, California

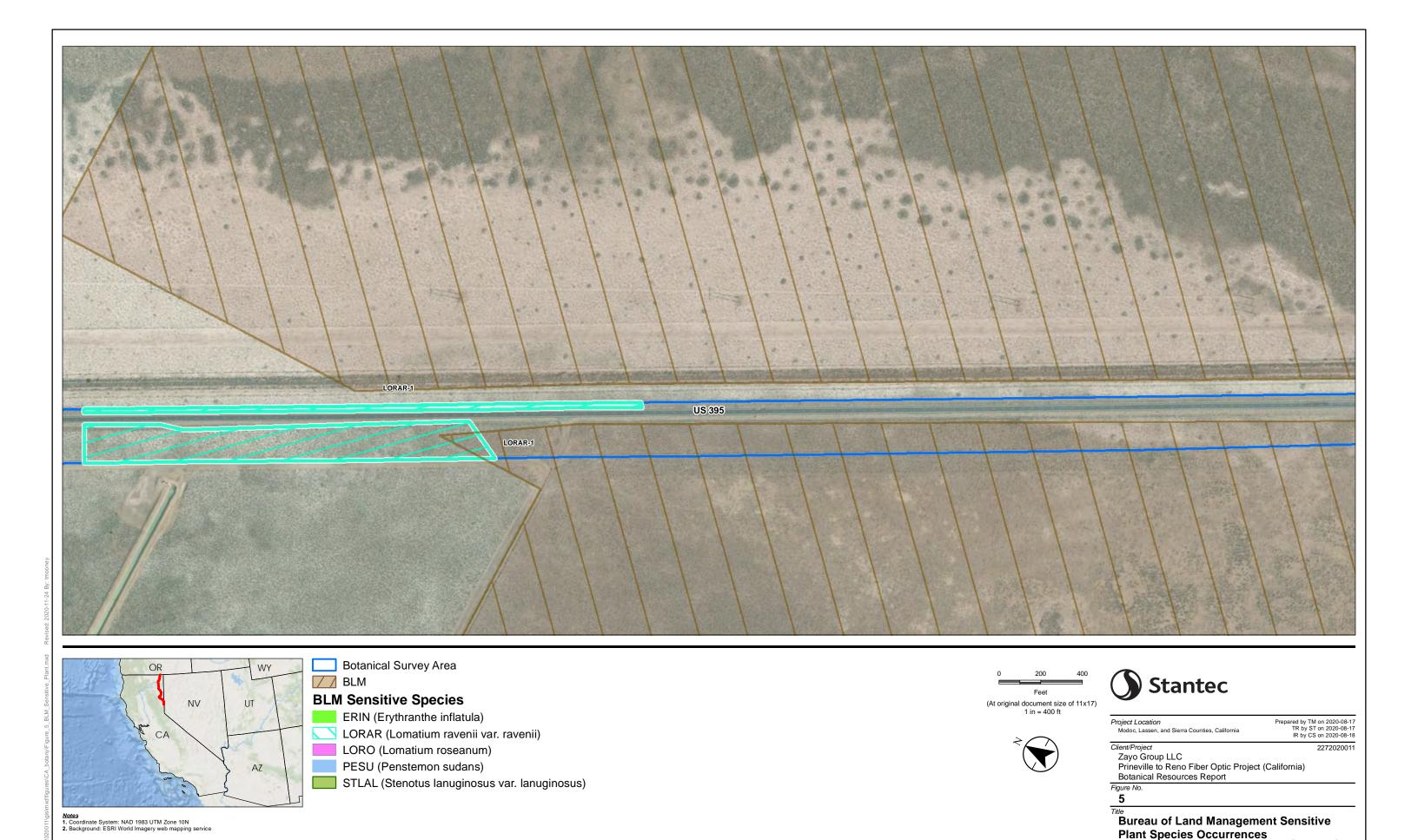
Prepared by TM on 2020-08-17 TR by ST on 2020-08-17 IR by CS on 2020-08-18 Client/Project
Zayo Group LLC
Prineville to Reno Fiber Optic Project (California)
Botanical Resources Report

Figure No.

5

Bureau of Land Management Sensitive Plant Species Occurrences

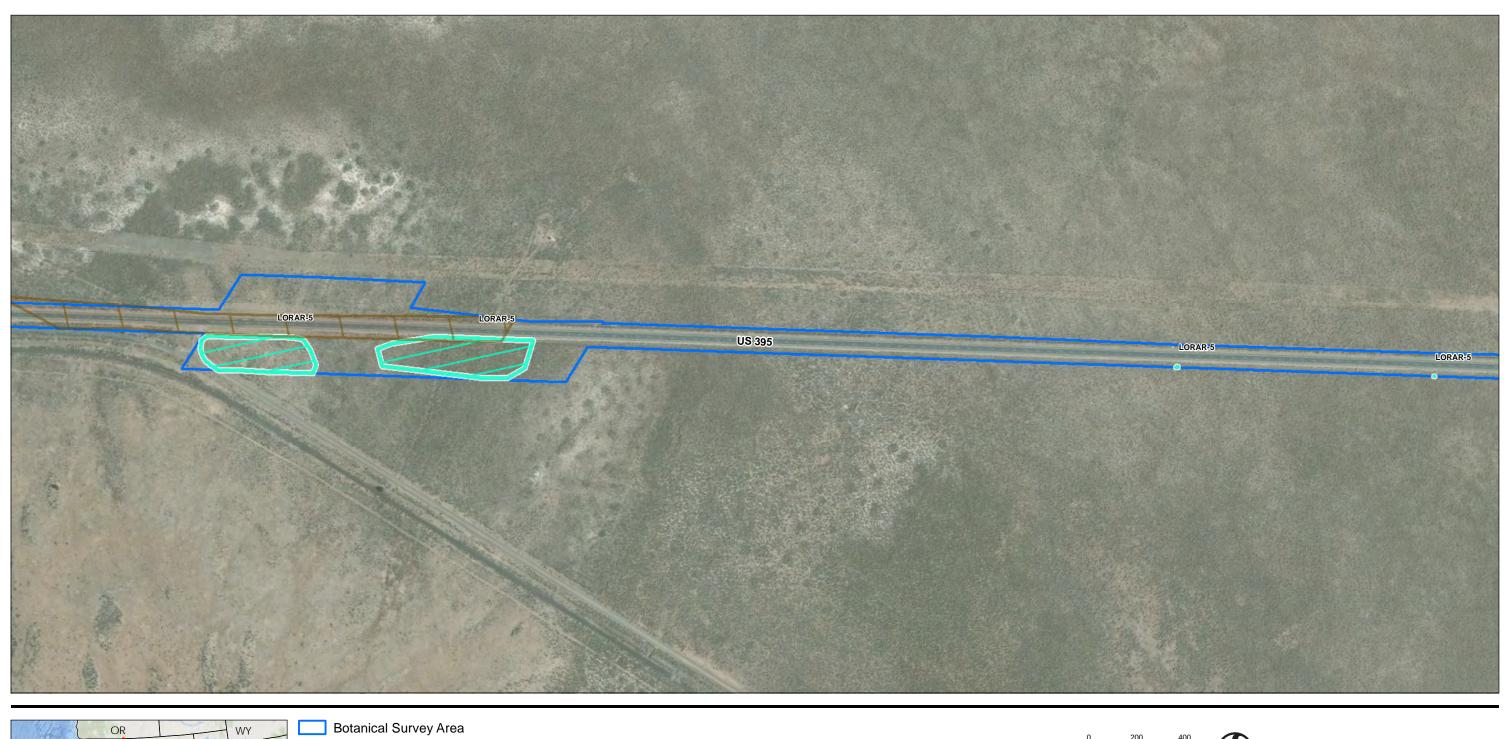
Page 57 of 166



Disclaimer: This document has been prepared based on information provided by others as cited in the Notes section. Stantec has not verified the accuracy and/or completeness of this information and shall not be responsibility for data supplied in electronic format, and the recipient accepts full responsibility for verifying the accuracy and/or completeness of the data.

**Plant Species Occurrences** 

Page 72 of 166





Notes
1. Coordinate System: NAD 1983 UTM Zone 10N
2. Background: ESRI World Imagery web mapping service

// BLM

#### **BLM Sensitive Species**


ERIN (Erythranthe inflatula)

LORAR (Lomatium ravenii var. ravenii)

LORO (Lomatium roseanum)

PESU (Penstemon sudans)

STLAL (Stenotus lanuginosus var. lanuginosus)







Project Location Modoc, Lassen, and Sierra Counties, California Prepared by TM on 2020-08-17 TR by ST on 2020-08-17 IR by CS on 2020-08-18

Client/Project

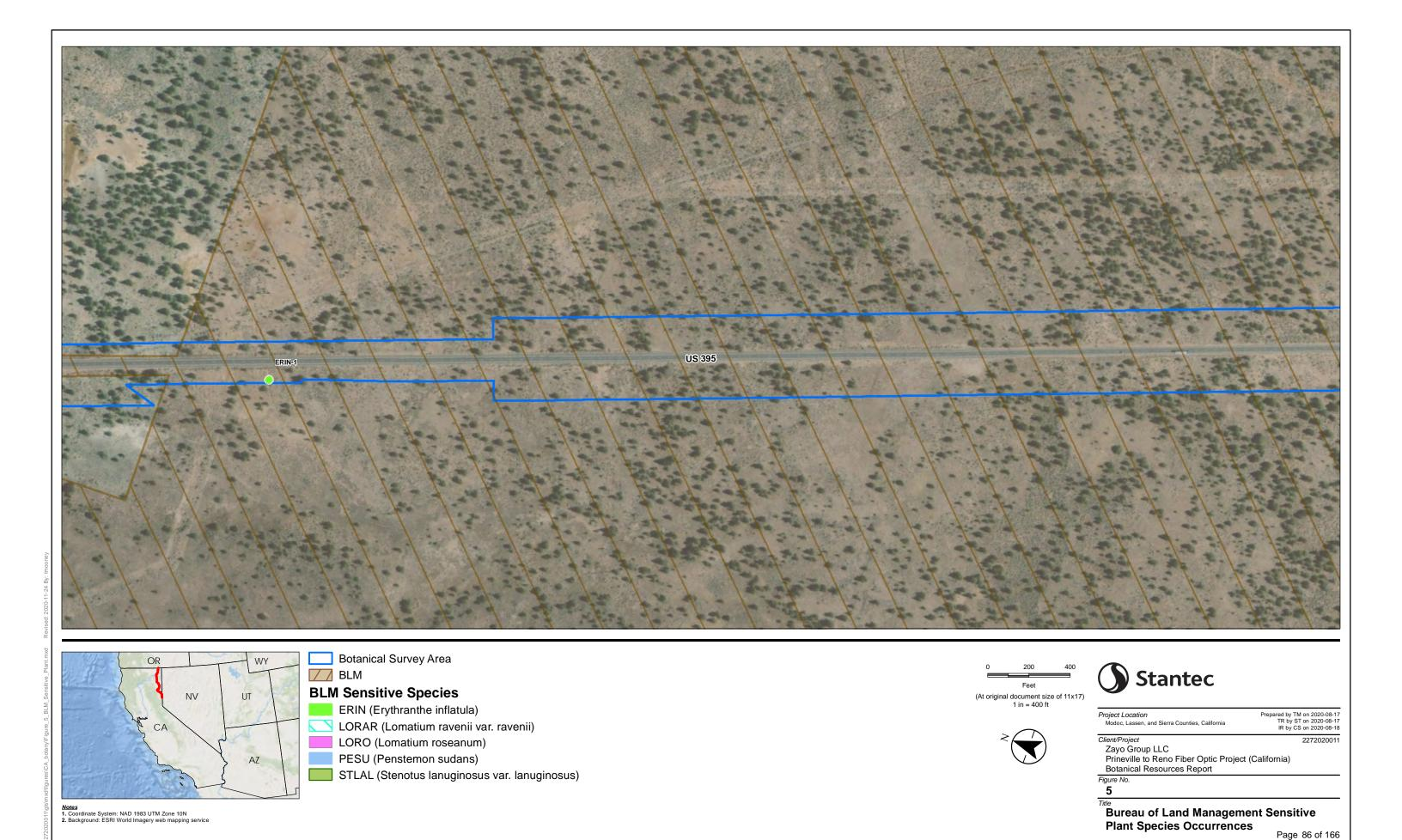
Zayo Group LLC
Prineville to Reno Fiber Optic Project (California)
Botanical Resources Report

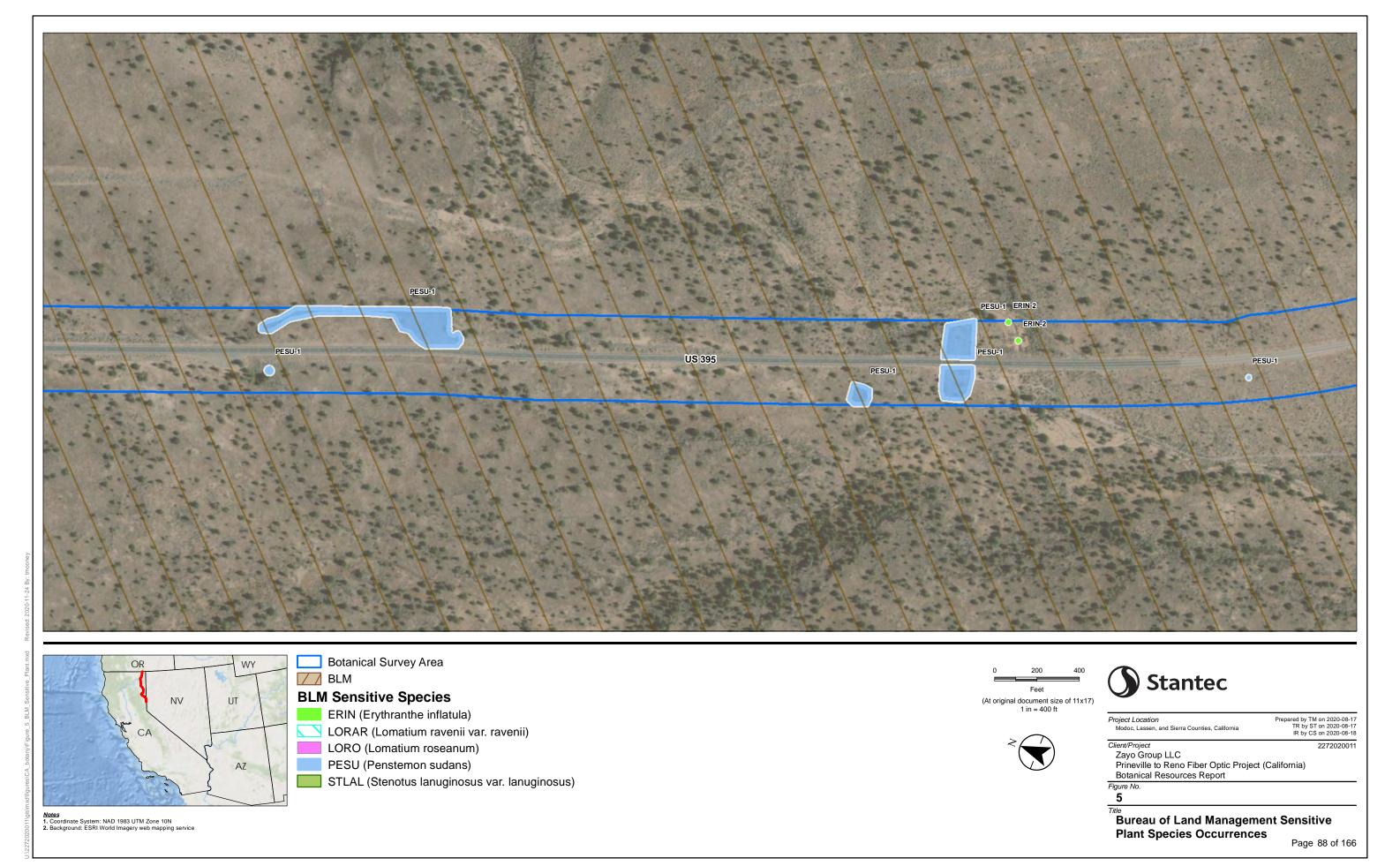
Figure No.

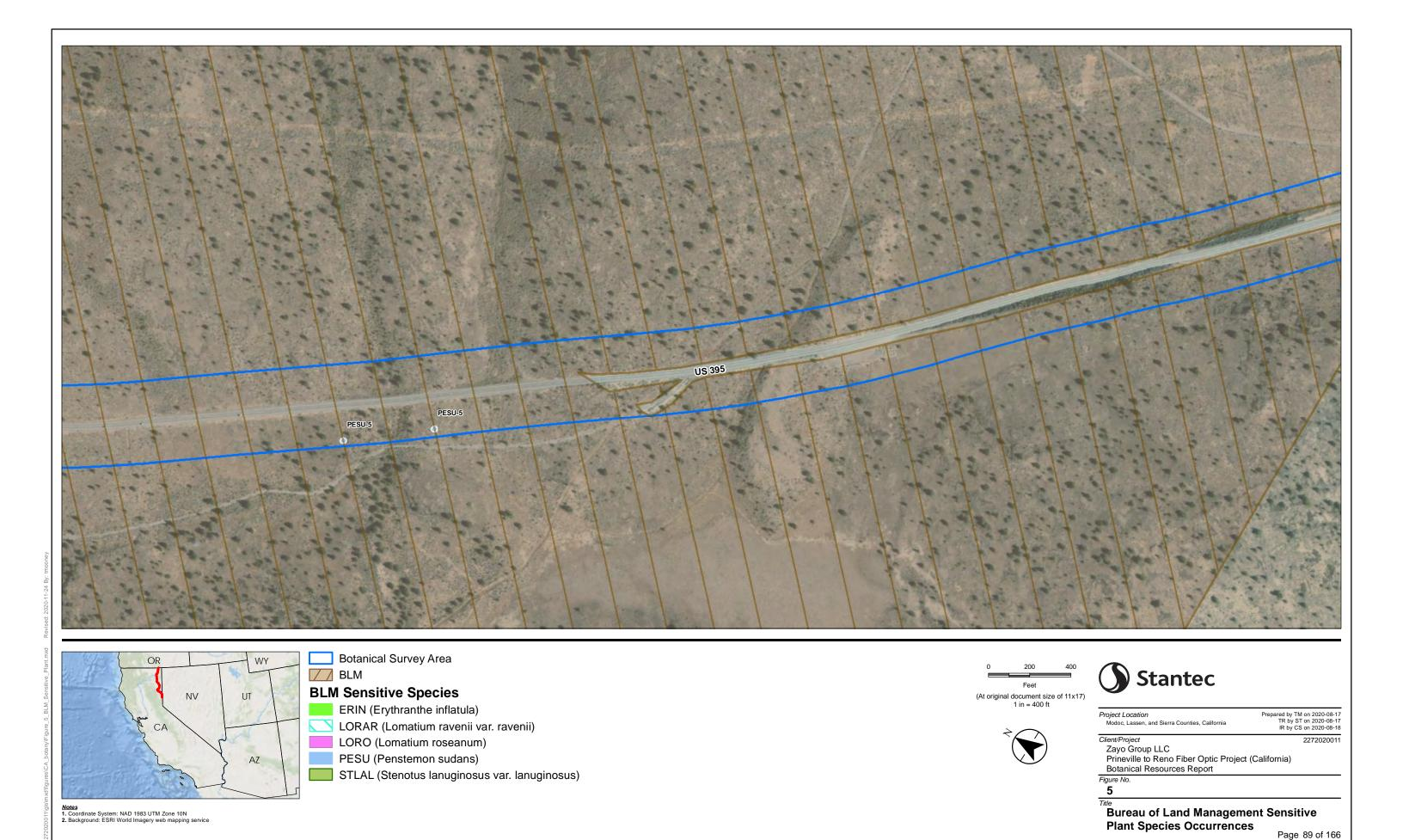
5

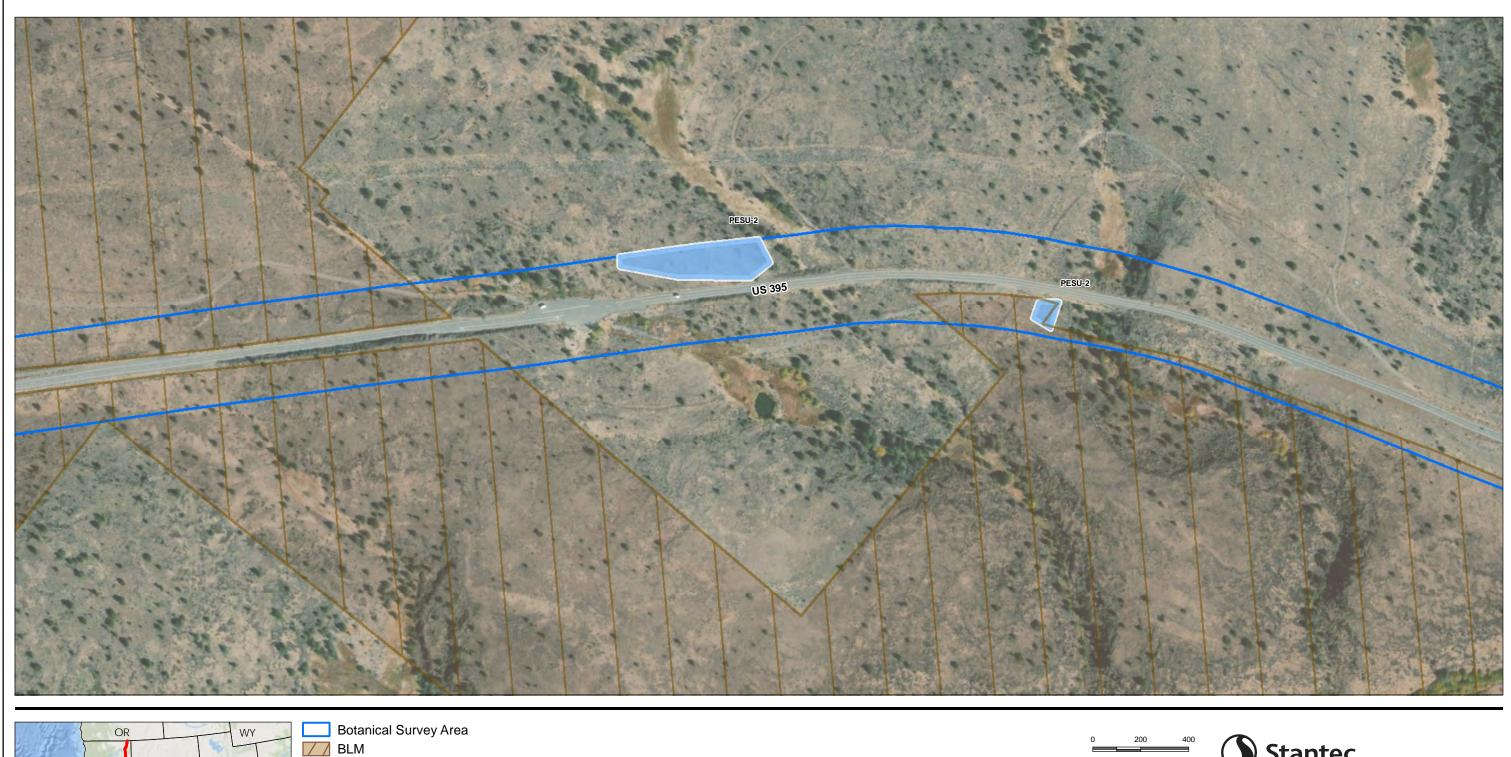
Bureau of Land Management Sensitive **Plant Species Occurrences** 

Page 81 of 166











**BLM Sensitive Species** 


ERIN (Erythranthe inflatula)

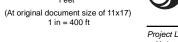
LORAR (Lomatium ravenii var. ravenii)

LORO (Lomatium roseanum)

PESU (Penstemon sudans)

STLAL (Stenotus lanuginosus var. lanuginosus)









Prepared by TM on 2020-08-17 TR by ST on 2020-08-17 IR by CS on 2020-08-18 Project Location Modoc, Lassen, and Sierra Counties, California

Client/Project
Zayo Group LLC
Prineville to Reno Fiber Optic Project (California)
Botanical Resources Report

Figure No.

5

Bureau of Land Management Sensitive Plant Species Occurrences

Page 90 of 166





## **BLM Sensitive Species**


ERIN (Erythranthe inflatula)

LORAR (Lomatium ravenii var. ravenii)

LORO (Lomatium roseanum)

PESU (Penstemon sudans)

STLAL (Stenotus lanuginosus var. lanuginosus)









Project Location Modoc, Lassen, and Sierra Counties, California

Client/Project
Zayo Group LLC
Prineville to Reno Fiber Optic Project (California)
Botanical Resources Report

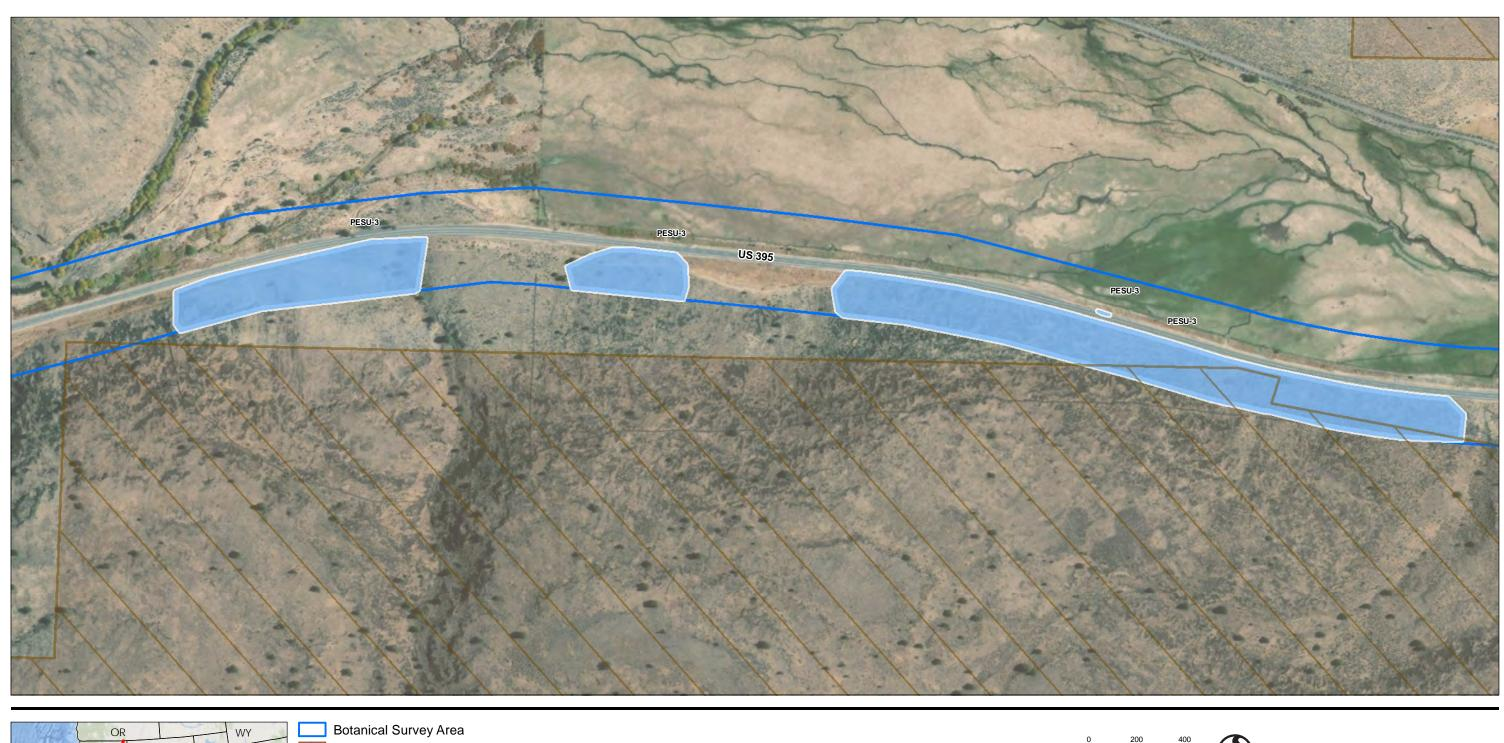
Figure No.

5

Bureau of Land Management Sensitive Plant Species Occurrences

Page 91 of 166

Prepared by TM on 2020-08-17 TR by ST on 2020-08-17 IR by CS on 2020-08-18





// BLM

#### **BLM Sensitive Species**

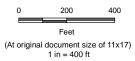
ERIN (Erythranthe inflatula)

LORAR (Lomatium ravenii var. ravenii)

LORO (Lomatium roseanum)

PESU (Penstemon sudans)

STLAL (Stenotus lanuginosus var. lanuginosus)







Prepared by TM on 2020-08-17 TR by ST on 2020-08-17 IR by CS on 2020-08-18 Modoc, Lassen, and Sierra Counties, California

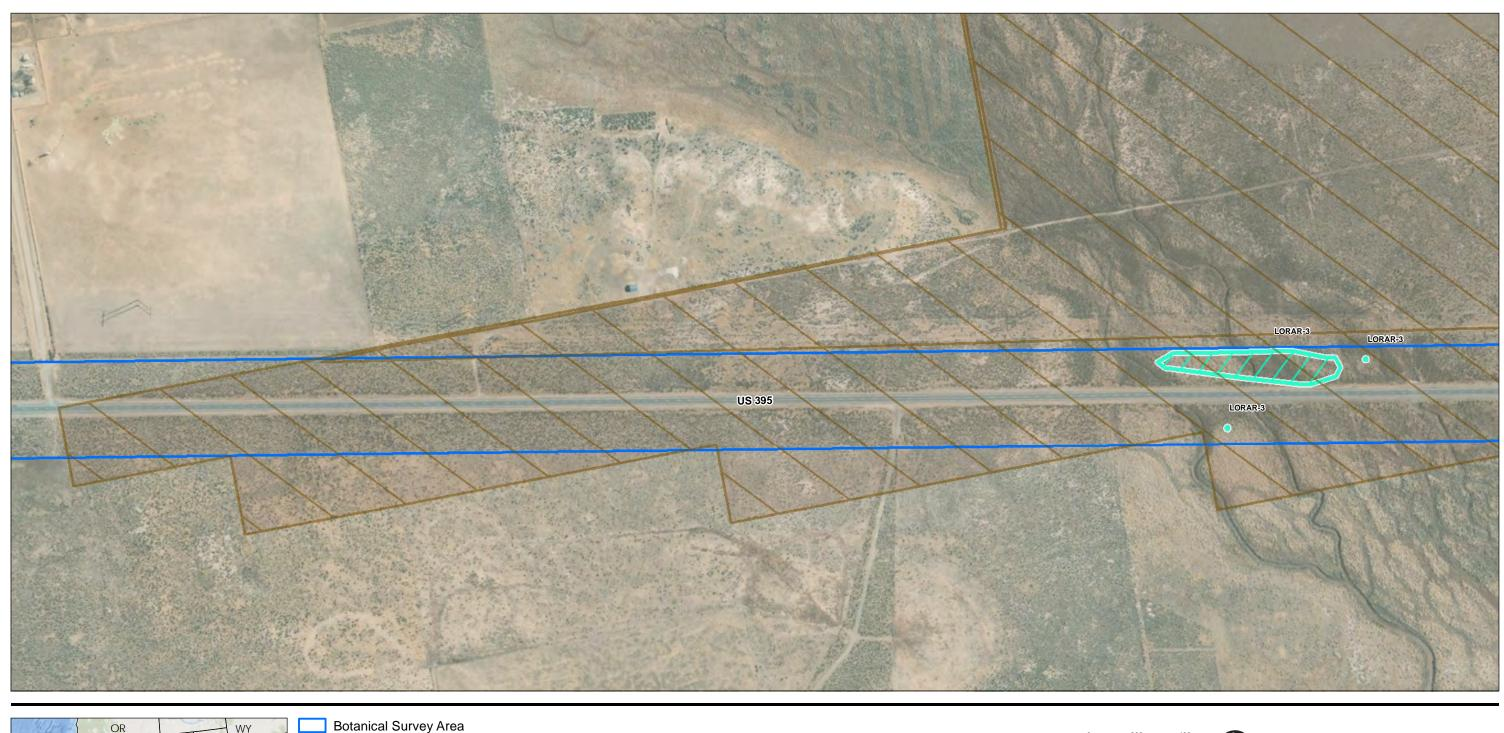
Client/Project
Zayo Group LLC
Prineville to Reno Fiber Optic Project (California)
Botanical Resources Report

Figure No.

5

Bureau of Land Management Sensitive Plant Species Occurrences

Page 92 of 166





// BLM

#### **BLM Sensitive Species**

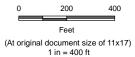
ERIN (Erythranthe inflatula)

LORAR (Lomatium ravenii var. ravenii)

LORO (Lomatium roseanum)

PESU (Penstemon sudans)

STLAL (Stenotus lanuginosus var. lanuginosus)







Project Location Modoc, Lassen, and Sierra Counties, California Prepared by TM on 2020-08-17 TR by ST on 2020-08-17 IR by CS on 2020-08-18

Client/Project

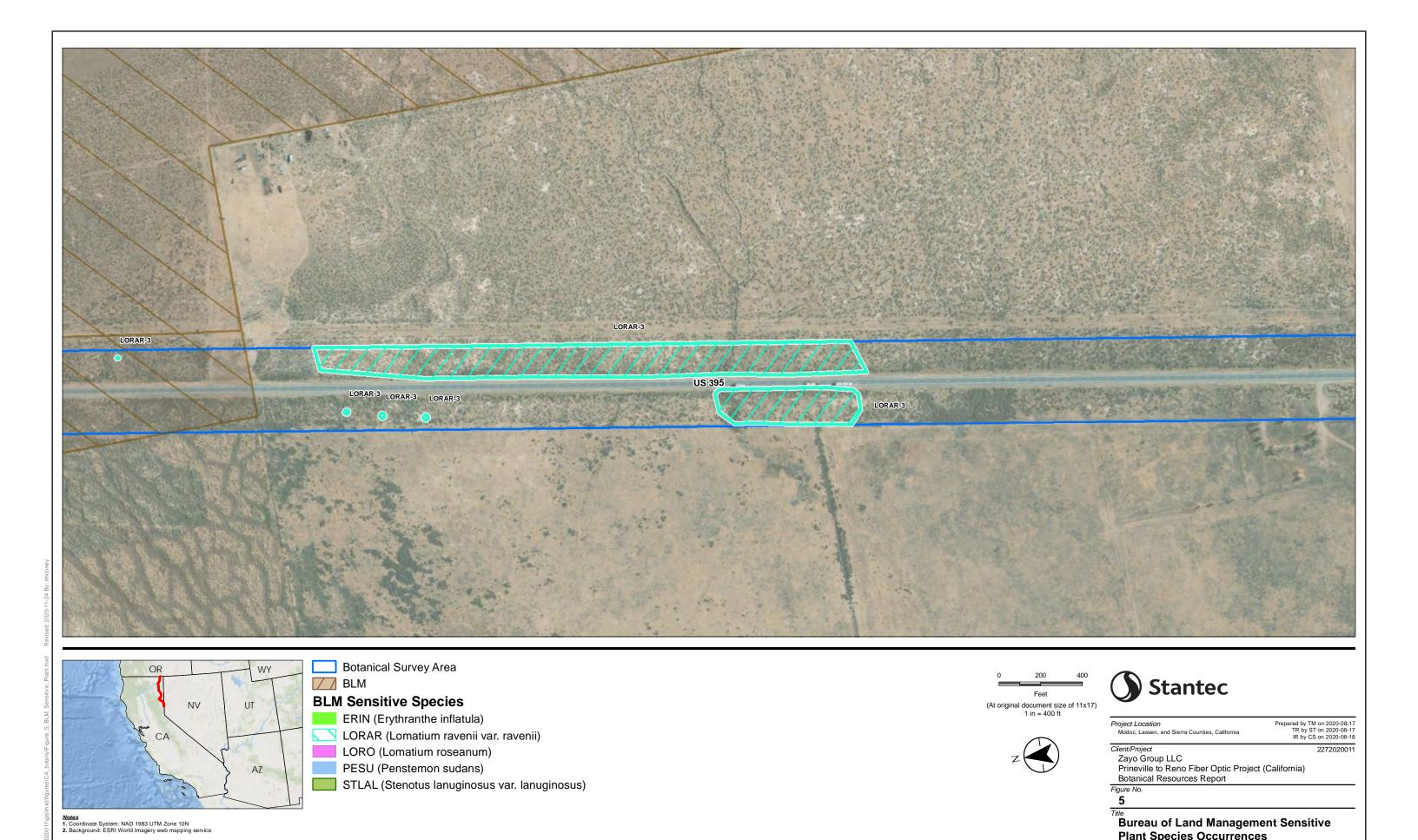
Zayo Group LLC
Prineville to Reno Fiber Optic Project (California)
Botanical Resources Report

Figure No.

5

Bureau of Land Management Sensitive **Plant Species Occurrences** 

Page 96 of 166



Disclaimer: This document has been prepared based on information provided by others as cited in the Notes section. Stantec has not verified the accuracy and/or completeness of this information and shall not be responsibility for data supplied in electronic format, and the recipient accepts full responsibility for verifying the accuracy and/or completeness of the data.

**Plant Species Occurrences** 

Page 97 of 166